


TROPICAL STORM BARRY BRIEFING

10:00 AM CDT Sunday, July 14, 2019

Prepared by: WFO New Orleans/Baton Rouge

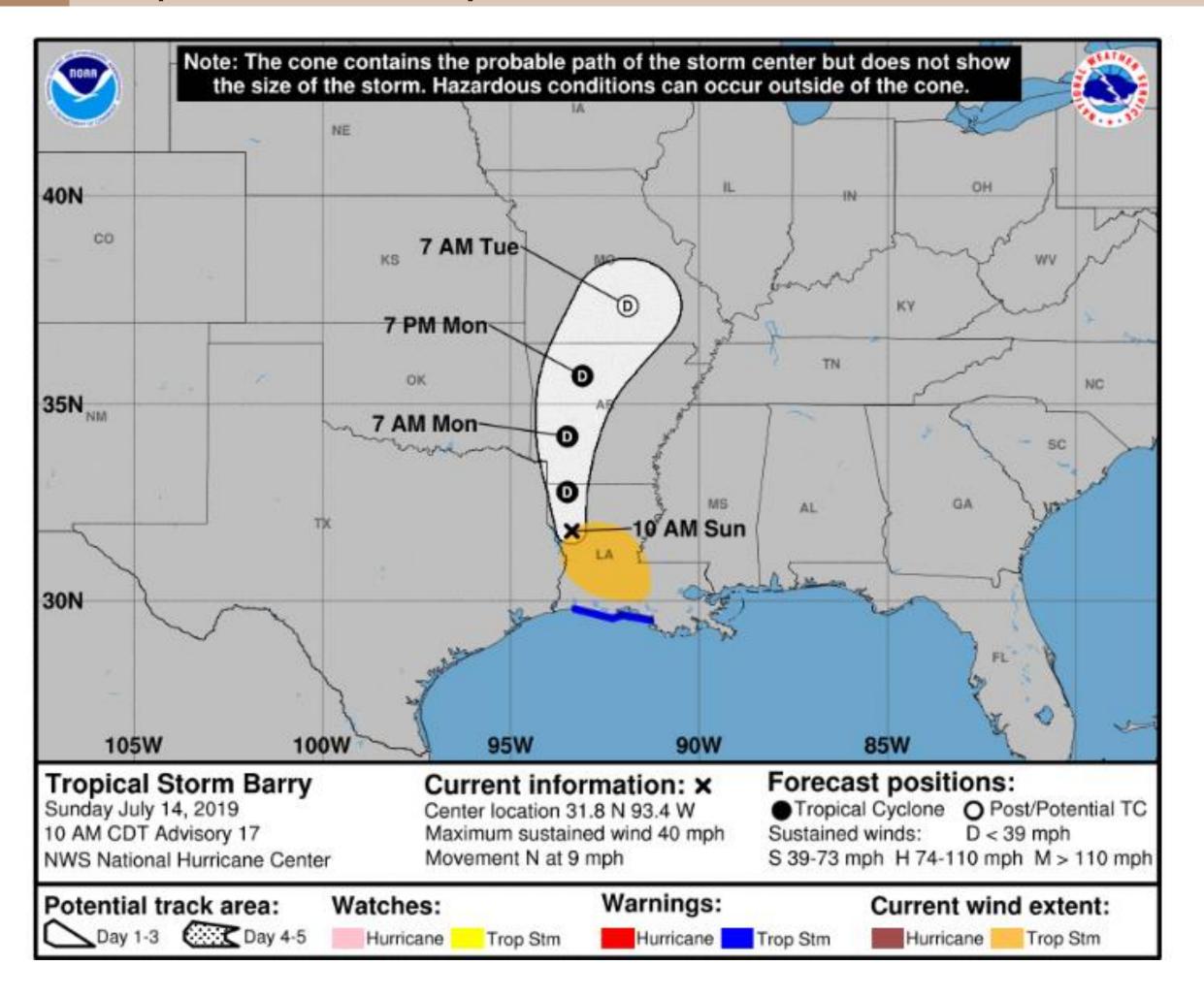






Situation Overview

Tropical Storm Barry



NOTE: Do not focus on the exact track. Impacts can occur well outside the area enclosed by the cone.

7/14/2019 10:31 AM



New Information

Tropical Storm Barry now has sustained winds of 40 mph and is about 50 miles south-southeast of Shreveport LA.

Immediate Concerns

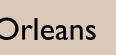
•

- Excessive rainfall and flash flooding remains the primary threat across the area. Bands of moderate to brief heavy rain have been redeveloping over southeast Louisiana and into southern Mississippi.
- Gusty winds 30 to 40 kt mainly in squalls.
- Isolated tornadoes and waterspouts.



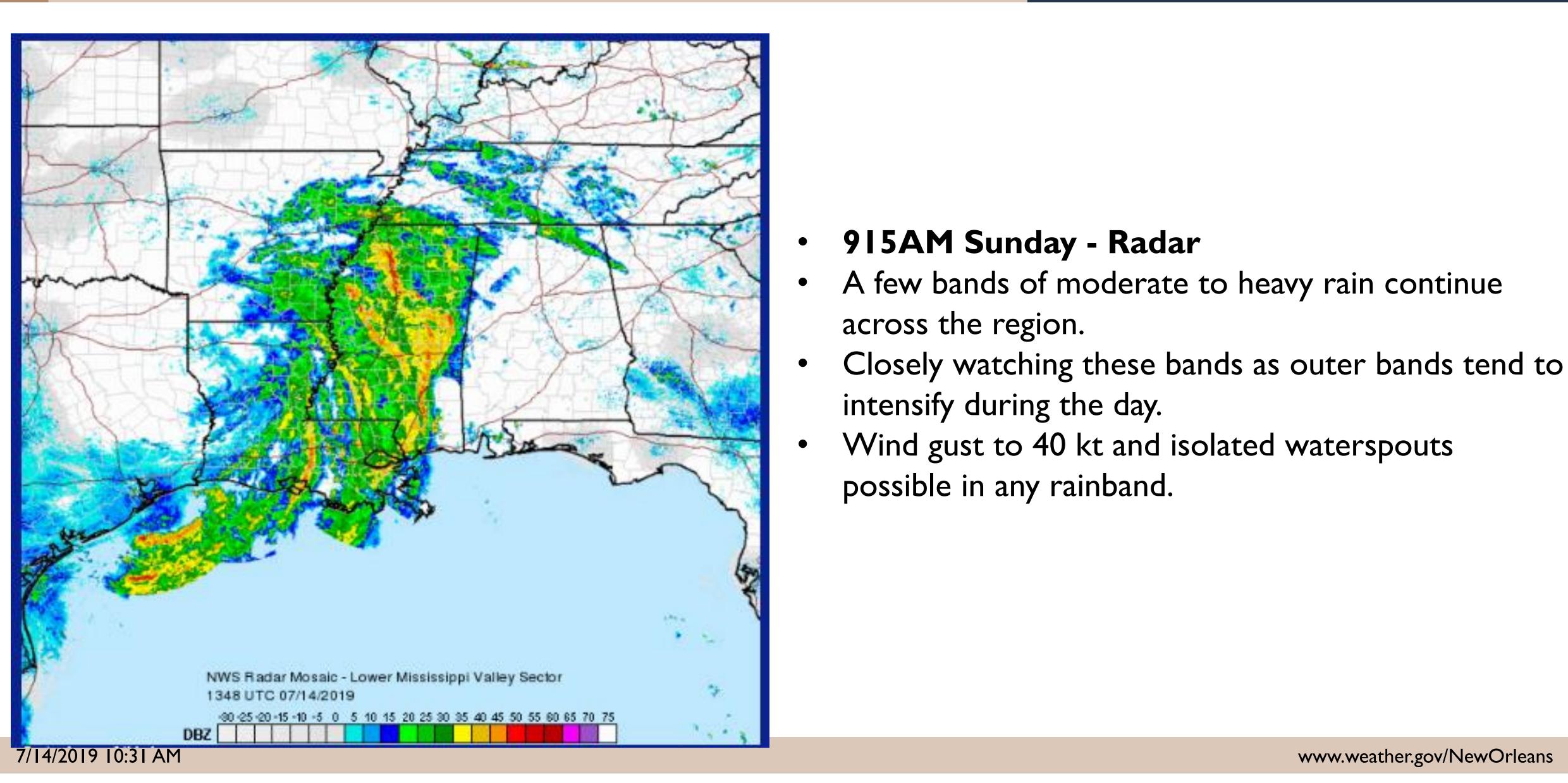






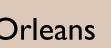
Current Radar View

Tropical Storm Barry







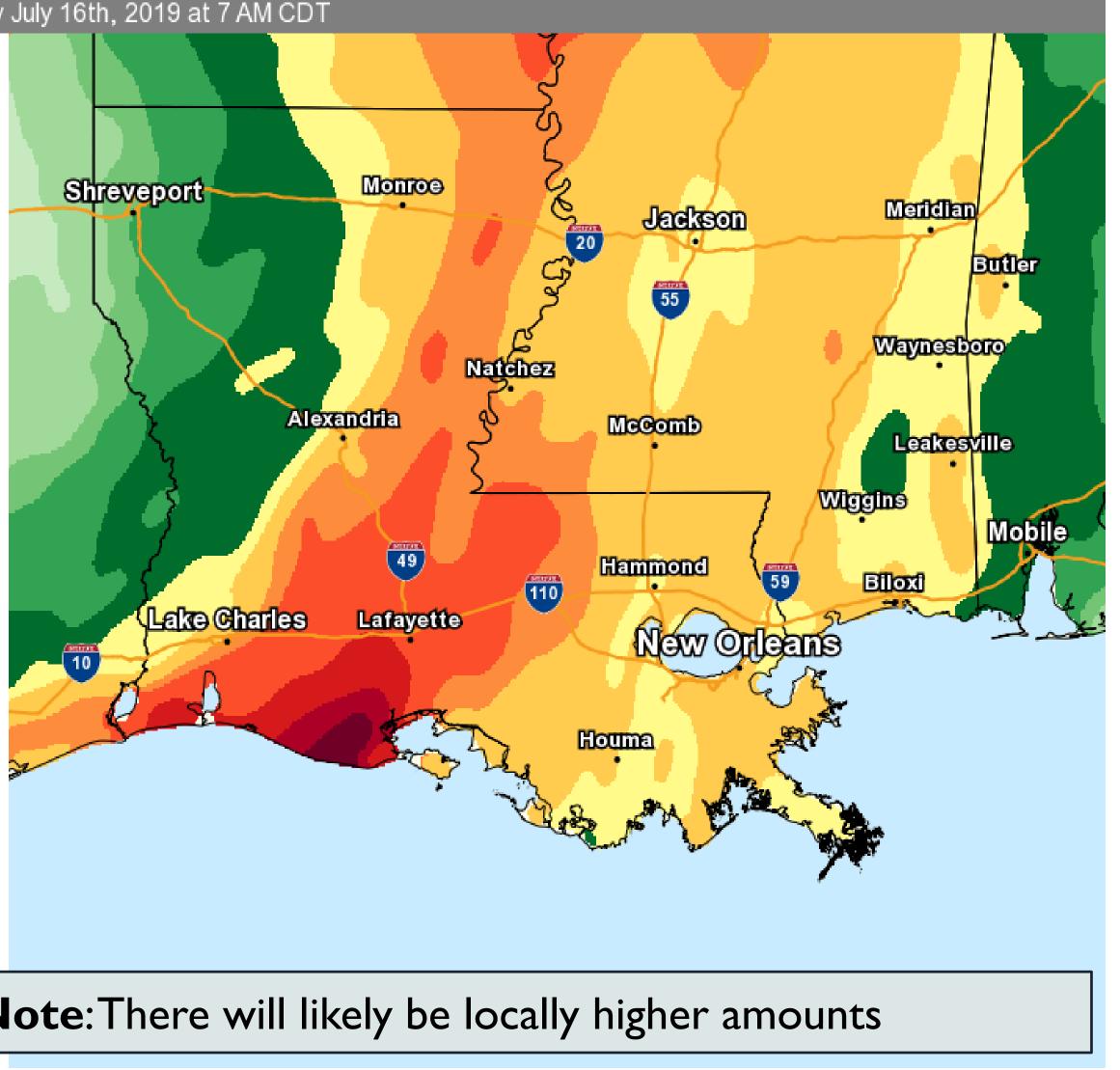


Expected Storm Total Rainfall

Tropical Storm Barry

Valid Ending Tuesday July 16th, 2019 at 7 AM CDT

Up to 0.1 inch 0.1 to 0.25 inches 0.25 to 0.5 inches 0.5 to 1.0 inches 1.0 to 1.5 inches 1.5 to 2.0 inches 2.0 to 3.0 inches 3.0 to 4.0 inches 4.0 to 6.0 inches 6.0 to 8.0 inches 💻 8.0 to 10.0 inches 10.0 to 15.0 inches 15.0 to 20.0 inches 20.0 to 30.0 inches 30.0 to 50.0 inches



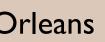
Note: There will likely be locally higher amounts

7/14/2019 10:31 AM



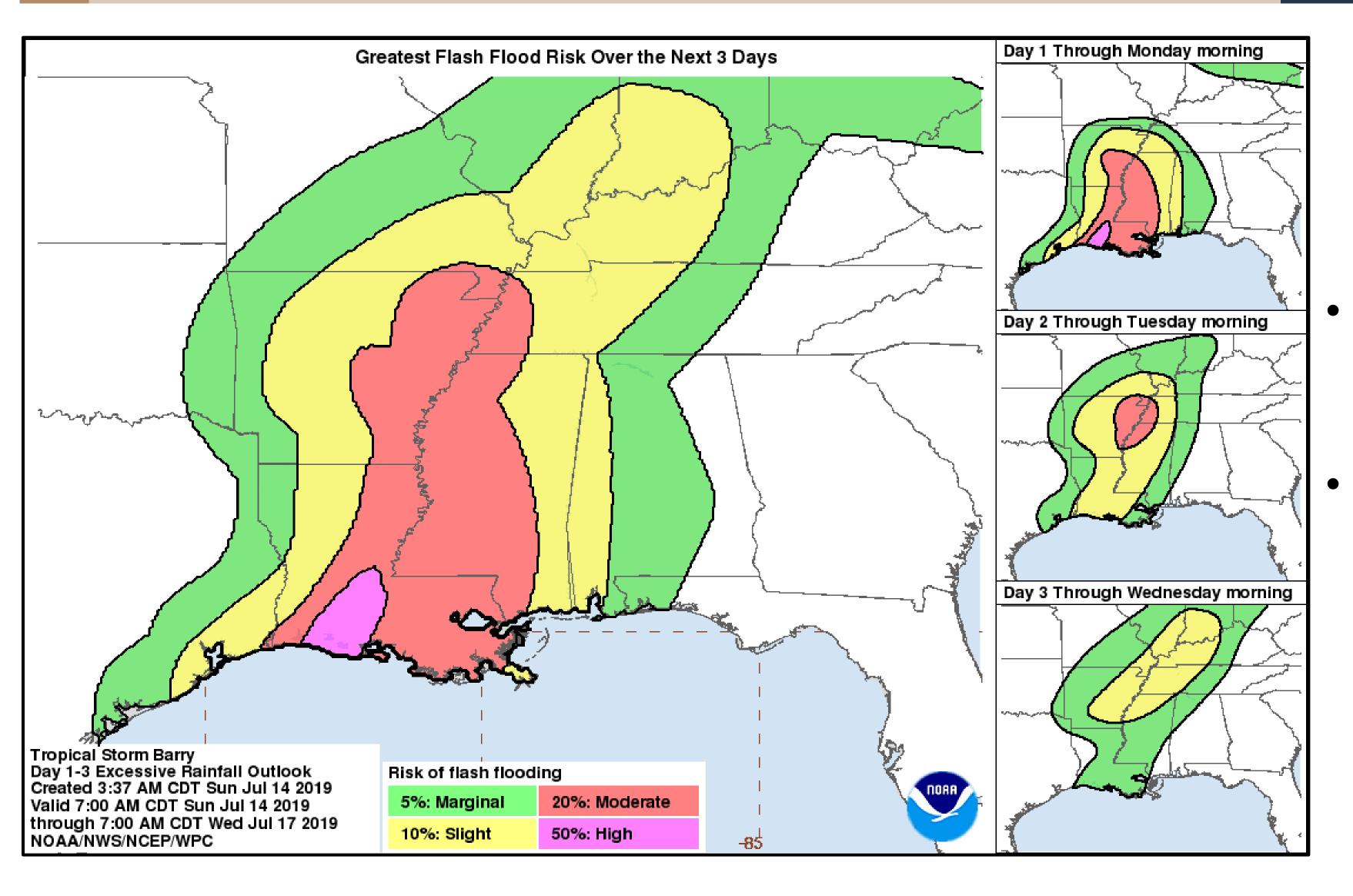
- Storm Total rainfall forecast valid tonight through Monday Night
- Additional 4 to 8 inches over a large area with locally higher amounts possible in any rain bands.
- Locally, most rain will occur today and tonight.





Excessive Rainfall Outlook

Tropical Storm Barry



7/14/2019 10:31 AM



New Orleans/Baton Rouge WEATHER FORECAST OFFICE

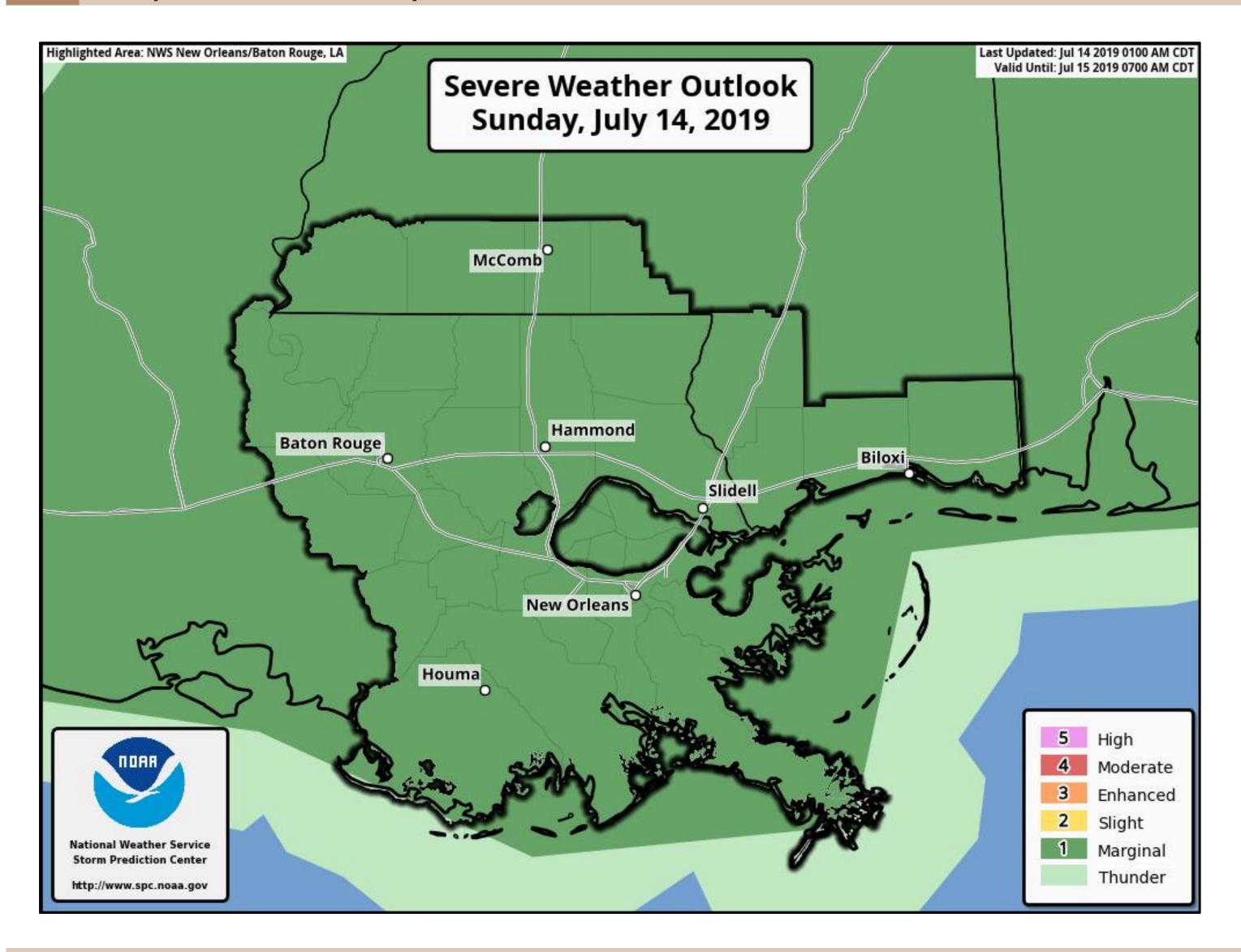
- Still looking at widespread 4 to 8 inches of rain with locally higher amounts possible.
- Any rain band that develops will have the potential to produce flash flooding.





Tornado Potential

Tropical Storm Barry



7/14/2019 10:31 AM



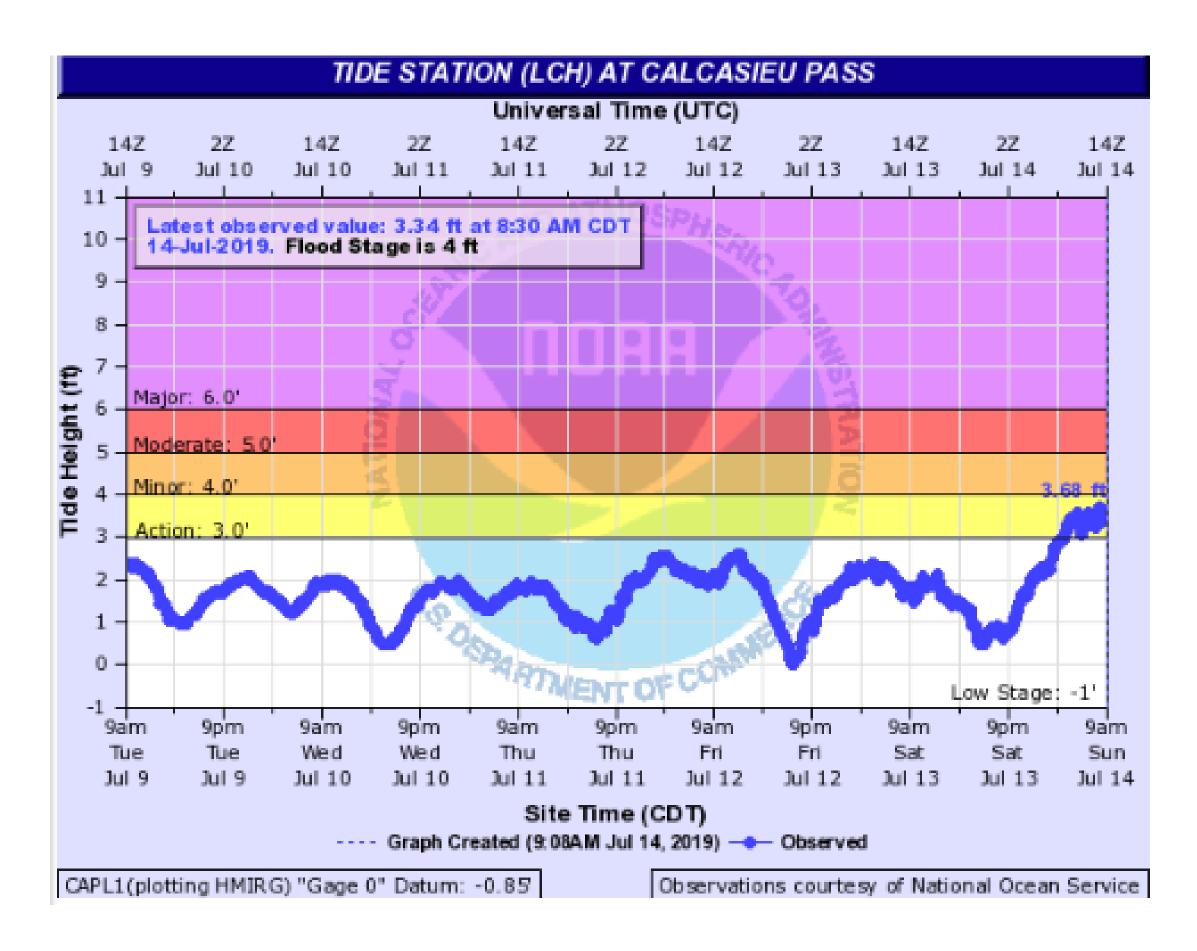
New Orleans/Baton Rouge WEATHER FORECAST OFFICE

Marginal risk of tornadoes through Today.



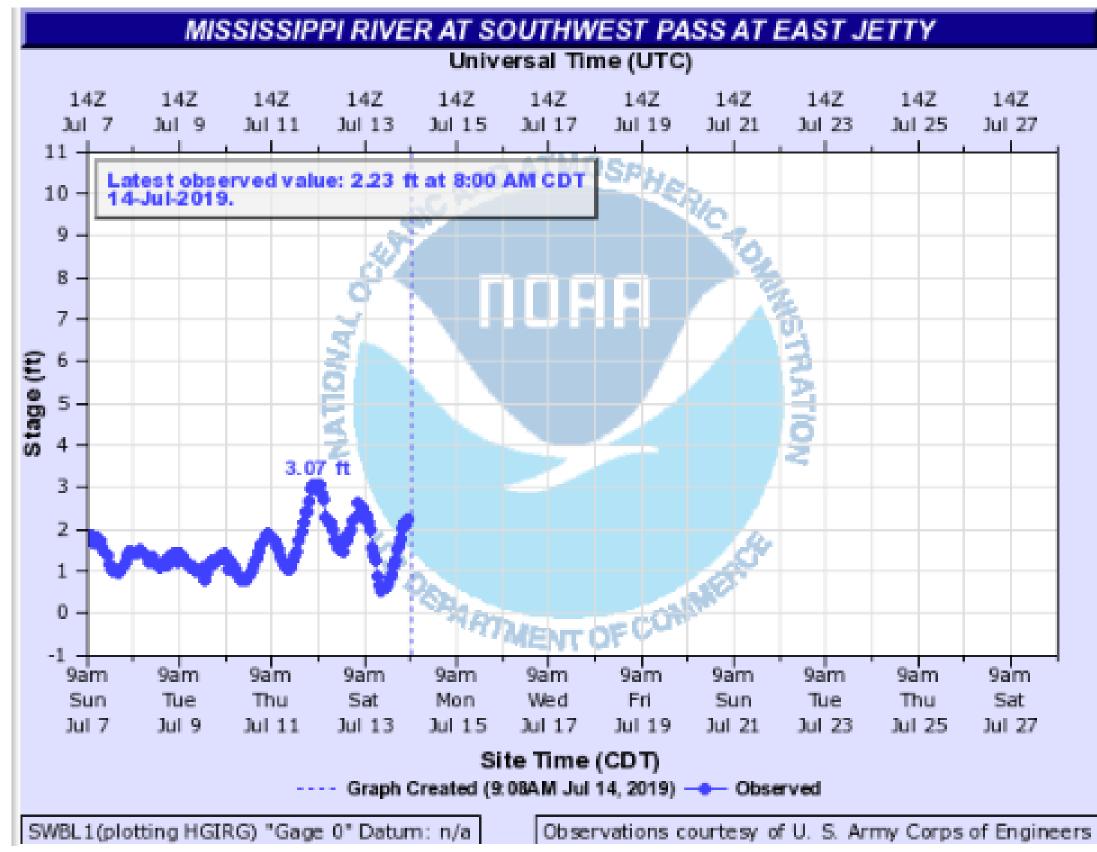
Local Tide Levels – Open Coast

Tropical Storm Barry




onshore south and southwest winds. Tides slowly decreasing during tonight and early Monday.





Tides still I to 2 feet above normal southeast areas, and 2 o 3 feet (locally higher) southwest coast due to

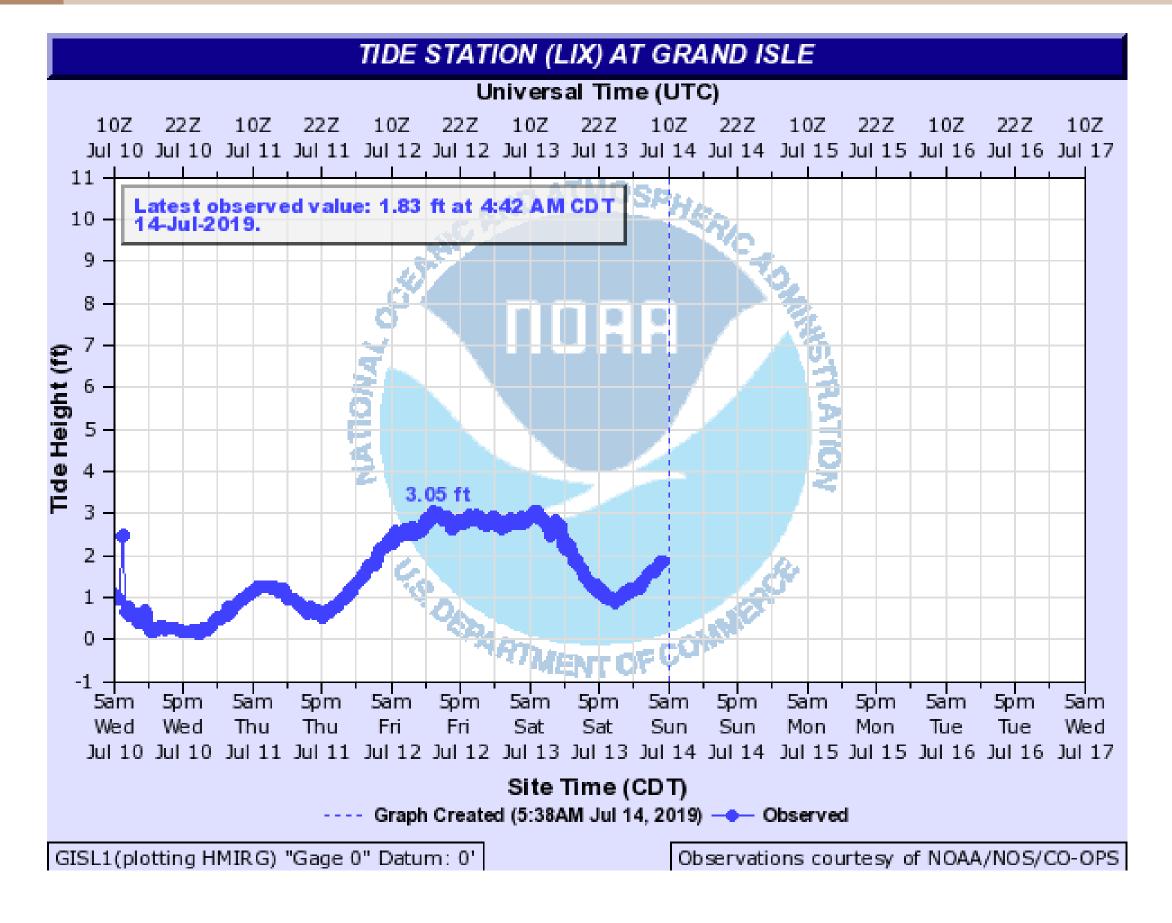






Local Tide Levels – Barataria Bay

Tropical Storm Barry



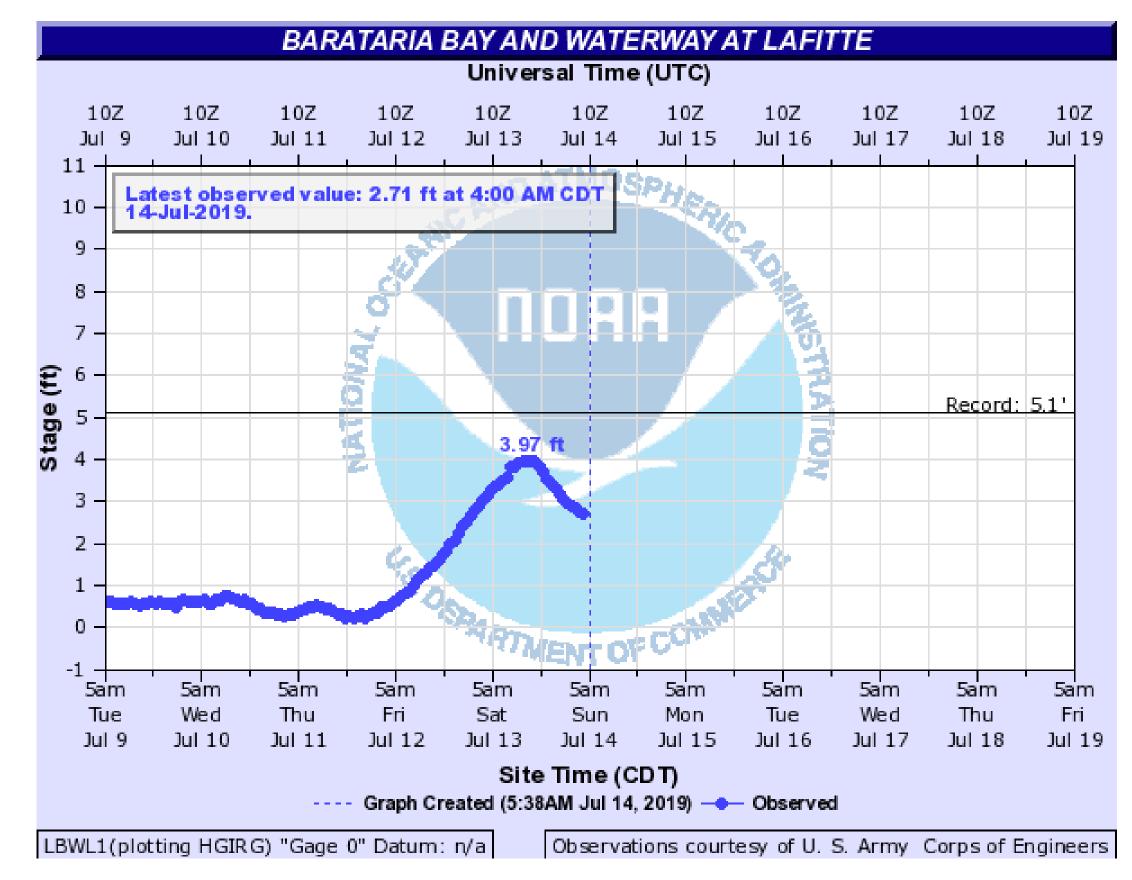
rise but should remain below yesterdays peak levels.

7/14/2019 10:31 AM





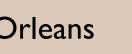
WEATHER FORECAST OFFICE



Tides are slowly climbing this morning at the front end of Barataria Bay as high tide approaches. This will slow the drop at the back end of the bay and eventually cause the tides to turn around and

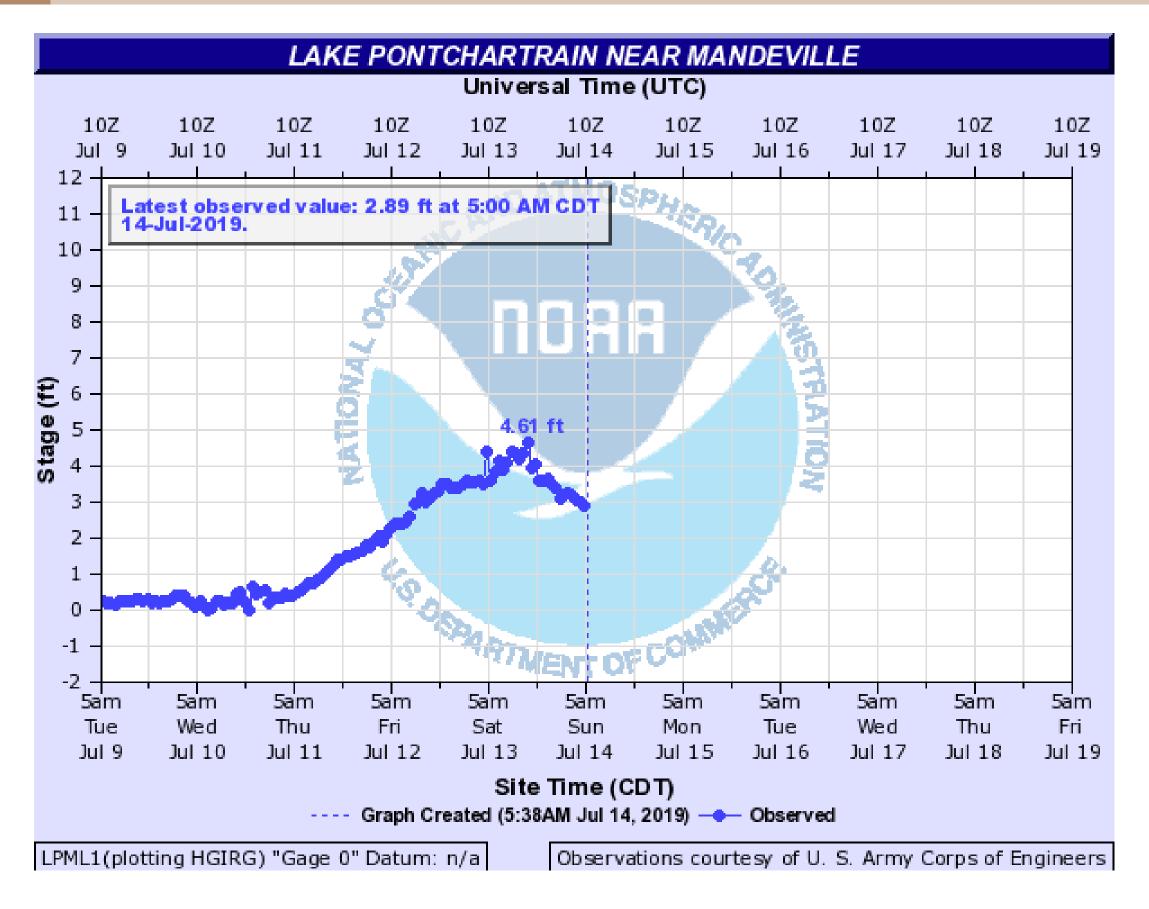






Local Tide Levels – Lake Pontchartrain

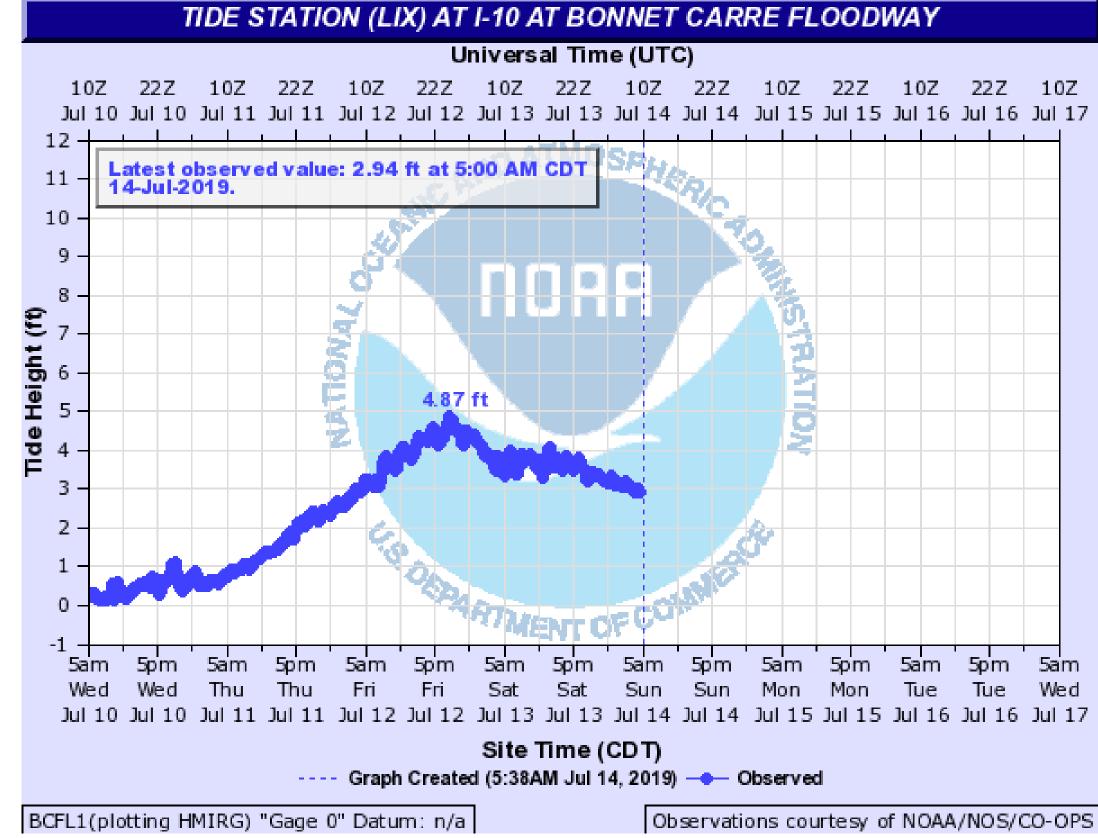
Tropical Storm Barry





New Orleans/Baton Rouge

WEATHER FORECAST OFFICE



Water levels in the Lake is slowly receding but look for above normal tide heights through Monday.

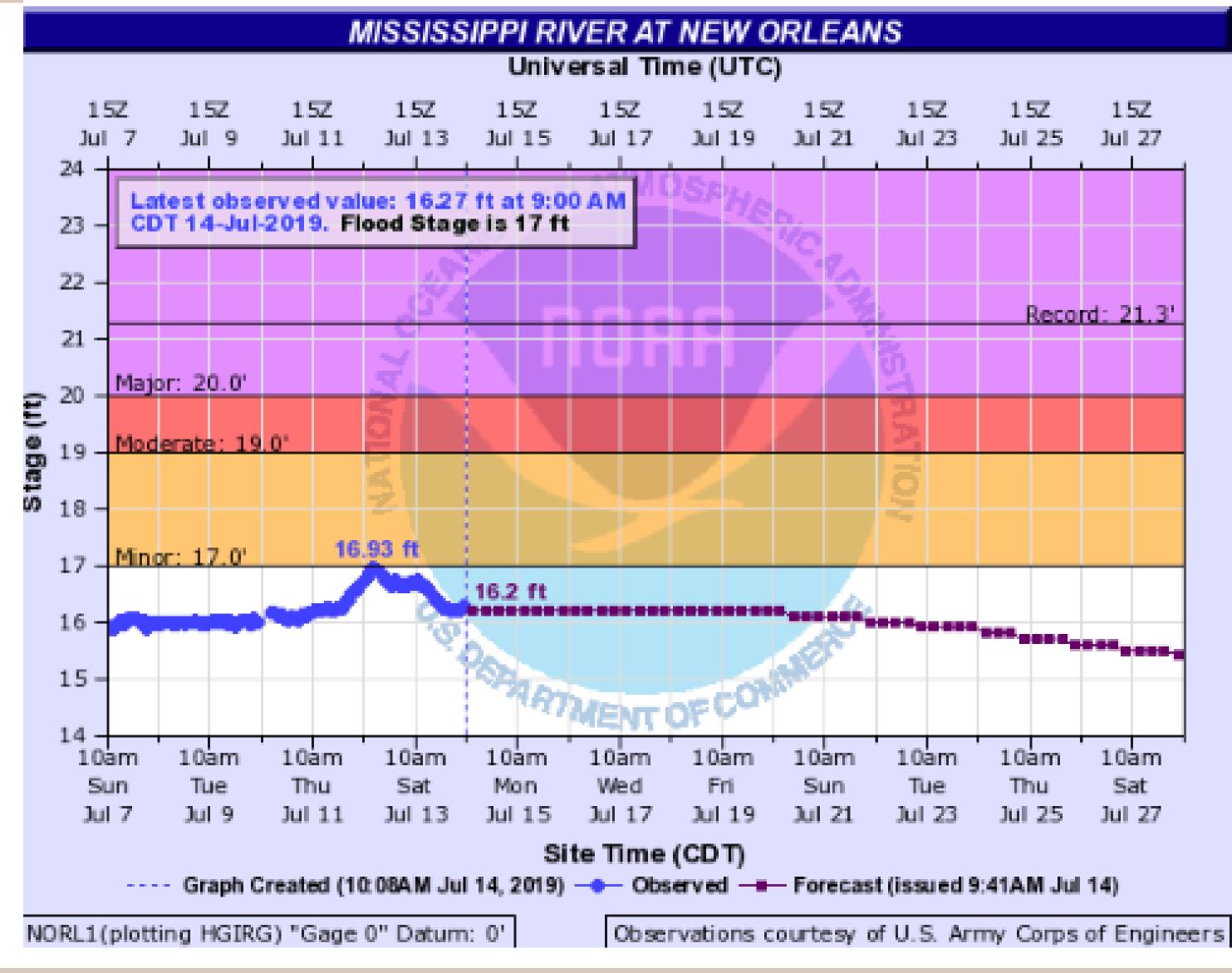






Mississippi River Forecast

New Orleans



7/14/2019 10:31 AM



New Orleans/Baton Rouge

WEATHER FORECAST OFFICE



Southwest Pass

TS Barry

Small Craft Advisory in effect today.

- At Southwest Pass

- Today south wind 20-25 gusts near 35kts; wave heights 6-9 feet. Scattered to locally numerous squalls
- Tonight south wind 20 kt. Seas 4 to 7 feet. Scattered thunderstorms. • Monday – south 15 to 20kts; wave heights 3 to 5 feet occasionally 7. Scattered
- thunderstorms.





Calcasieu Pass

TS Barry

• Tropical Storm Warning is in effect today.

- At Calcasieu Pass

- squalls
- Monday south 15 to 20 kts; Seas 4 to 6 feet. Scattered thunderstorms.



• Today south wind 25-30 kt with frequent gusts to 40kts; wave heights 6 -10 feet. Numerous

• Tonight – south wind 20-25 kt with gust 30 kt. Seas 5 to 8 feet. Scattered thunderstorms.





Tropical Storm Barry

- Tropical Storm Barry inland over central Louisiana and weakening. Barry is moving north 9 mph, and should continue to weaken to a
- depression later today.
- Bands of showers and thunderstorms extend well south and southeast of the center of circulation and are affecting the coastal waters, especially the southwest and south central area.
- Gust to tropical storm strength in squall and isolated waterspouts/tornadoes over coastal waters.
- Water levels along coast still elevated but will slowly diminish over next 36 hours.

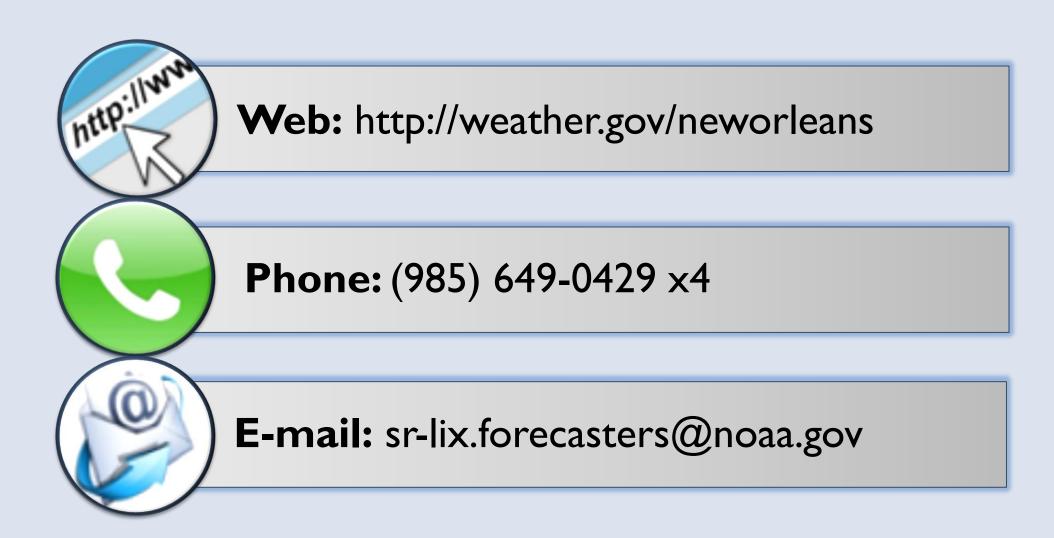












Contact Information



You can always get the latest graphics and information for this storm at www.hurricanes.gov

www.weather.gov/NewOrleans

